M E M O R A N D U M

To: Vanore Regional Planning Commission

From: Laura Smith, Planner

Date: September 24, 2024

Subject: October 1, 2024, Vonore Regional Planning Commission Agenda

AGENDA VONORE REGIONAL PLANNING COMMISSION Vonore City Hall Board Room Tuesday, October 1st, 2024 6:00 p.m.

- I. Call to Order
- II. Approval of minutes from the September 3rd, 2024 meeting.
- III. Planned Agenda Items
 - A. Site plan, Kevin Hartzog for Havco expansion of 50,000 square feet and 2story office building, Industrial Drive, Tax Map 028 Parcel 034.00, 040.22, and 040.23, M-2, Heavy Industrial District;
 - B. Site plan, accessory structure, Dean Shields for Vonore Baptist Church, 714 Church St., Tax Map 028, Parcel 005.00 and 005.01, R-2, High Density Residential District;
 - C. Discussion, zoning ordinance, permitted uses in the C-3, Highway Business District and short-term rentals.
- IV. Other Business
- V. Adjournment

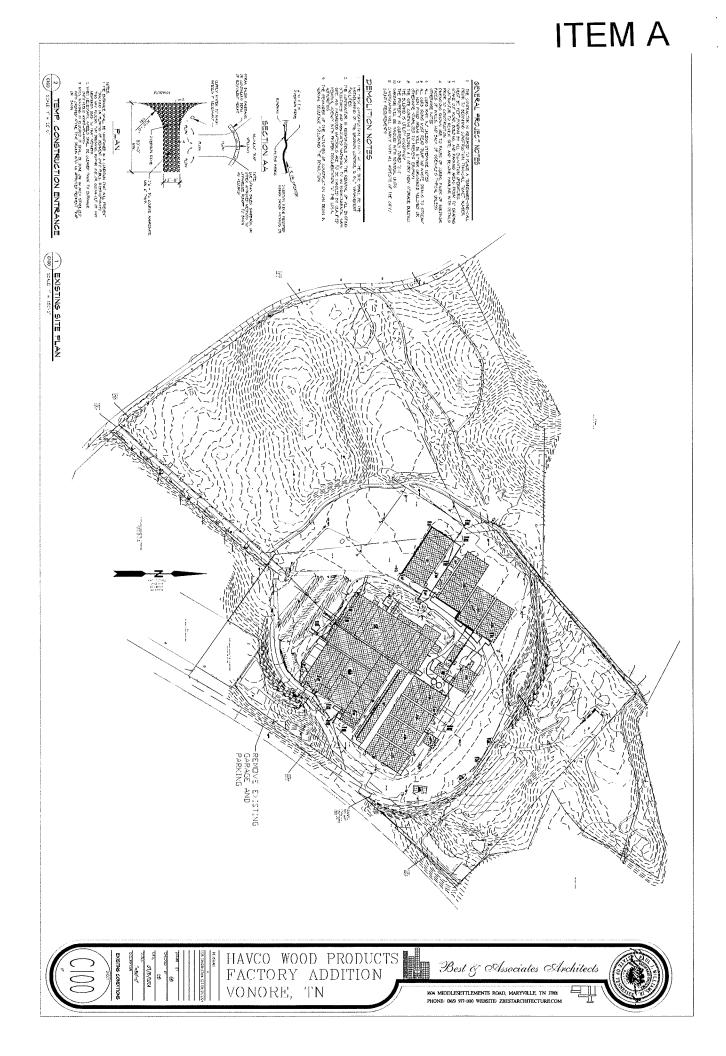


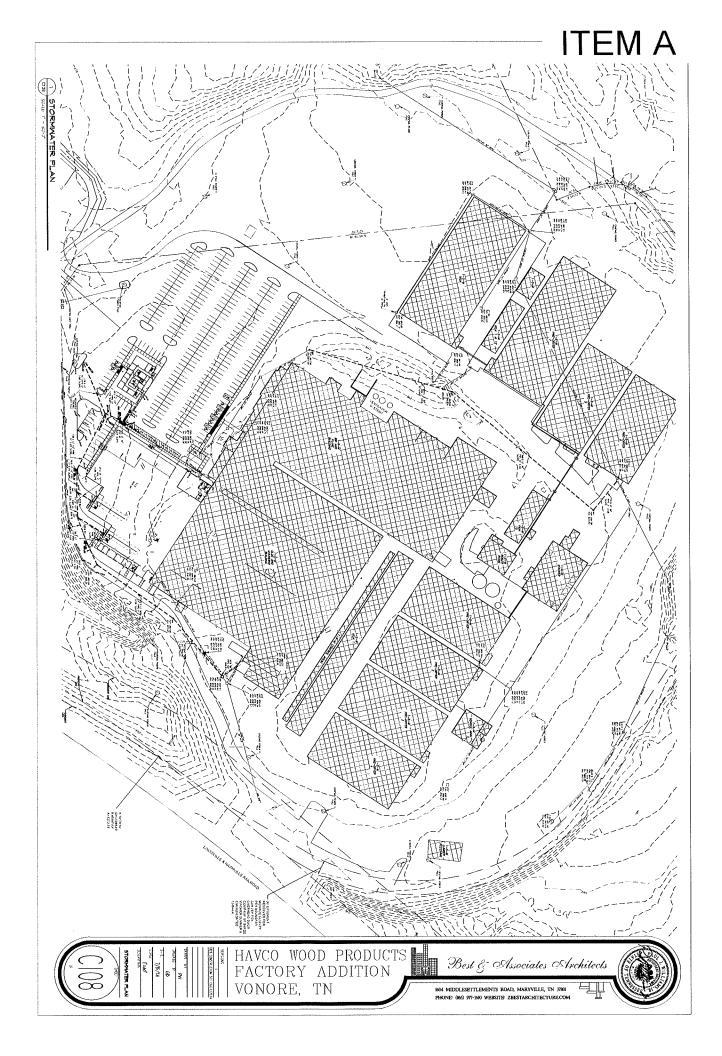
ITEM A Tennessee Property Viewer



ITEM A

ANNON LIKE CONTRACT ANNALS	SYMBOLS	EXERCISE EARIN Second Principle EXERCISE EARIN Second Principle EXERCISE Conserts Second Principle EXERCISE Conserts Second Principle EXERCISE Second Principle Second Principle EXERCISE Second P	MATERIAL LEGEND
	VONORE, TN	HAVCO WOOD PRODUCTS FACTORY ADDITION	
Fanados Na SPRAC Orge Fanas Carlas, Seg Fanas Carlas, Ne Carlas Carlas, Ne Carlas Carlas, Ne Carlas Carlas, Ne Carlas, Carlas, Sector Sector, Ne Carlas, Sector Sector, Ne Carlas, Carlado Factor, Ne Victor, Brand Carlado Factor, Ne Victor, Brand Carlado, Sactor, Brand Carlado, Sactor, Brand Carlado, Sactor, Carlas, Brand Carlado, Sactor, Carlas, Car	NTR MARKES DATES	GEOQUARD JAGE # SHEET HANGE SSLED REST REAL MRL GREP CEC SPECA	DRAWING INDEX
ALE (0) 4.4. (0) 4.5. (0) 4.5. (0) 4.5. (0) 5. (0		JUE ALLEVANCE JUE ALL	CODEL INFORMATION CODEL INFORMATION CODEL INFORMATION CODEL INFORMATION CODEL INFORMATION CODEL INFORMATION CODEL INFORMATION CODEL INFORMATION CODEL INFORMATION CODEL INFORMATION CODEL INFORMATION CODEL INFORMATION CODEL INFORMATION CODEL INFORMATION CODEL INFORMATION CODEL INFORMATION CODEL INFORMATION CODEL INFORMATION CODEL INFORMATION CODEL INFORMATION CODEL INFORMATION CODEL INFORMATION CODEL INFORMATION CODEL INFORMATION CODEL INFORMATION CODEL INFORMATION CODEL INFORMATION CODEL INFORMATION CODEL INFORMATION CODEL INFORMATION CODEL INFORMATION CODEL INFORMATION CODEL INFORMATION CODEL INFORMATION CODEL INFORMATION CODEL INFORMATION CODEL INFORMATION CODEL INFORMATION CODEL INFORMATION CODEL INFORMATION CODEL INFORMATION CODEL INFORMATION CODEL INFORMATION CODEL INFORMATION CODEL INFORMATION CODEL INFORMATION CODEL INFORMATION CODEL INFORMATION CODEL INFORMATION CODEL INFORMATION CODEL INFORMATION CODEL INFORMATION CODEL INFORMATION CODEL INFORMATION CODEL INFORMATION CODEL INFORMATION CODEL INFORMATION CODEL INFORMATION CODEL INFORMATION CODEL INFORMATION CODEL INFORMATION CODEL INFORMATION CODEL INFORMATION CODEL INFORMATION CODEL INFORMATION CODEL INFORMATION CODEL INFORMATION CODEL INFORMATION CODEL INFORMATION CODEL INFORMATION CODEL INFORMATION CODEL INFORMATION CODEL INFORMATION CODEL INFORMATION CODEL INFORMATION CODEL INFORMATION CODEL INFORMATION CODEL INFORMATION CODEL INFORMATION CODEL INFORMATION CODEL INFORMATION CODEL INFORMATION CODEL INFORMATION CODEL INFORMATION CODEL INFORMATION CODEL INFORMATION CODEL INFORMATION CODEL INFORMATION CODEL INFORMATION CODEL INFORMATION CODEL INFORMATION CODEL INFORMATION CODEL INFORMATION CODEL INFORMATION CODEL INFORMATION CODEL INFORMATION CODEL INFORMATION CODEL INFORMATION CODEL INFORMATION CODEL INFORMATION CODEL INFORMATION CODEL INFORMATION CODEL





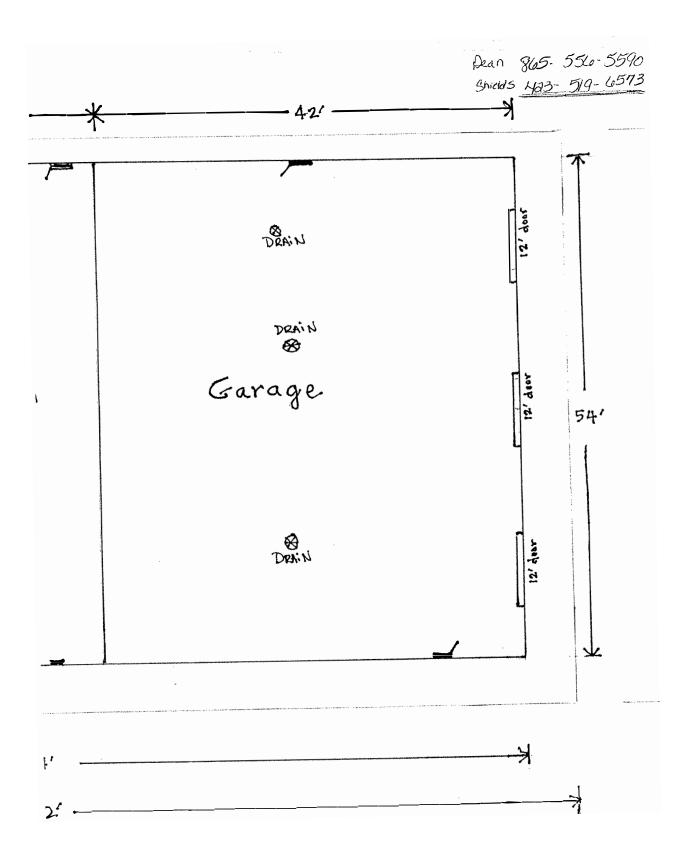


Tennessee Property viewer

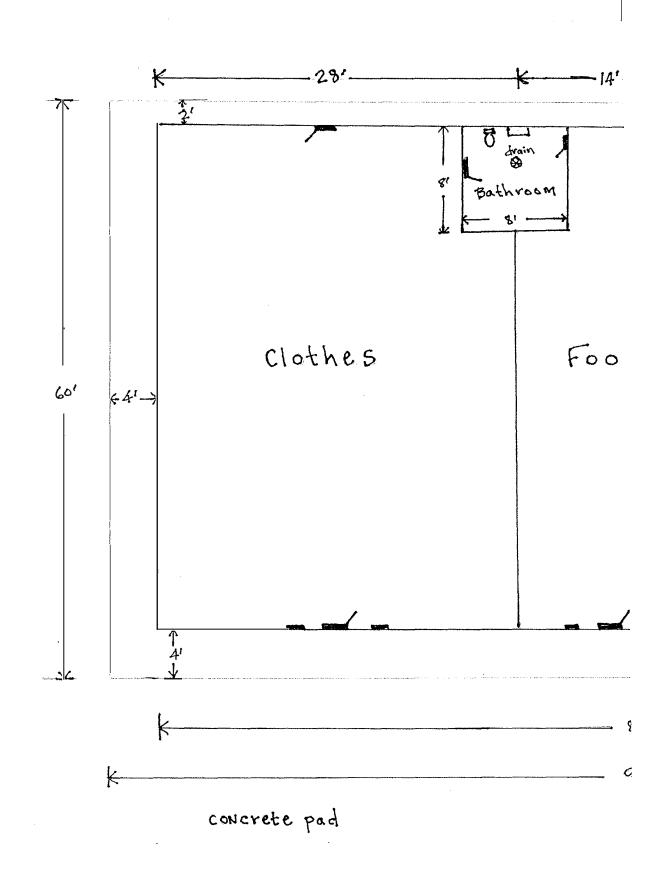
2



ITEM B



•



. ...